

COMMISSIONERS: STAN VANDERWERF (CHAIR) CAMI BREMER (VICE-CHAIR) LONGINOS GONZALEZ, JR. HOLLY WILLIAMS CARRIE GEITNER

PLANNING AND COMMUNITY DEVELOPMENT DEPARTMENT CRAIG DOSSEY, EXECUTIVE DIRECTOR

TO: El Paso County Planning Commission

Brian Risley, Chair

FROM: Nina Ruiz, Planning Manager

Jeff Rice, PE, Senior Engineer Craig Dossey, Executive Director

RE: Project File #: VA-20-004

Project Name: Western Mining Museum

Parcel No.: 62072-00-017

OWNER:	REPRESENTATIVE:
Western Museum of Mining & Industry	
225 North Gate Boulevard	
Colorado Springs, CO 80921	

Commissioner District: 1

Planning Commission Hearing Date:	11/2/2021
Board of County Commissioners Hearing Date	11/16/2021

EXECUTIVE SUMMARY

A request by the Western Museum of Mining & Industry for approval of a variance of use to allow a business event center. The 28.39-acre parcel is zoned RR-5 (Rural Residential) and is located at the southeast corner of the Interstate 25 and North Gate Boulevard Interchange and is within Section 7, Township 12 South, Range 66 West of the 6th P.M. The subject parcel is located within the <u>Black Forest Preservation Plan</u> (1987).

A. REQUEST/WAIVERS/DEVIATIONS/AUTHORIZATION

Request: A request by the Western Museum of Mining & Industry for approval of a variance of use to allow a business event center.



Waiver(s)/Deviation(s): There are no waivers or deviations requested in association with the variance of use request.

Authorization to Sign: There are no documents associated with this application that require signing.

B. PLANNING COMMISSION SUMMARY

Request Heard:

Recommendation:

Waiver Recommendation:

Vote:

Vote Rationale:

Summary of Hearing:

Legal Notice:

C. APPROVAL CRITERIA

Pursuant to Section 5.3.4 of the <u>Land Development Code</u>, the Planning Commission and Board of County Commissioners may consider the following criteria in approving a variance of use:

- The strict application of any of the provisions of this Code would result in peculiar and exceptional practical difficulties or undue hardship.
- The proposed use is compatible with the surrounding area, harmonious with the character of the neighborhood, not detrimental to the surrounding area, not detrimental to the future development of the area, and not detrimental to the health, safety, or welfare of the inhabitants of the area and County;
- The proposed use will be able to meet air, water, odor or noise standards established by County, State or federal regulations during construction and upon completion of the project;
- The proposed use will comply with all applicable requirements of this Code and all applicable County, State and federal regulations except those portions varied by this action;
- The proposed use will not adversely affect wildlife or wetlands;
- The applicant has addressed all off-site impacts;
- The site plan for the proposed variance of use will provide for adequate parking, traffic circulation, open space, fencing, screening, and landscaping; and/or
- Sewer, water, storm water drainage, fire protection, police protection, and roads will be available and adequate to serve the needs of the proposed variance of use as designed and proposed.

D. LOCATION

North: CS (Commercial Service) Commercial South: City of Colorado Springs Commercial East: City of Colorado Spriongs Vacant

West: RR-5 (Residential Rural) Interstate 25/U.S. Air Force Academy

E. BACKGROUND

The 20-acre parcel was legally created by deed on April 26, 1965 (Bk. 2070, Pg. 727). The parcel was zoned A-4 (Agricultural) when zoning was first initiated for this area of unincorporated El Paso County on September 20, 1965, (BoCC Resolution No. 434870). A rezoning of the property from A-4 (Agricultural) to A-5 (Agricultural), as well as an approval of location for a museum was approved on May 1, 1975 (reference attached File No. P75002Z and File No. AL-75-3). The Land Development Code in 1975 defined a museum as "a building in which works of artistic, historical and scientific value are cared for and exhibited". Due to nomenclature changes to the Code, the A-5 zoning district was renamed as the RR-5 (Rural Residential) zoning district. A museum, as a new use, would no longer be an allowed use in the RR-5 zoning district.

On August 7, 2019, Code Enforcement staff received information from the County Engineer that the WMMI had continued to advertise and hold events on the property that were unrelated to the museum activities, such as an Indie Festival, Oktober Fest, farmer's markets, and other similar events. On August 14, 2019, a notice of violation was issued for violations of Table 5-1, Principal Uses, and Table 5-2, Accessory Uses, of the Land Development Code (LDC). Specifically, the violations were for operating outdoor concerts, outdoor amusement centers, flea markets, and agritainment activities in the RR-5 zoning district. On August 20, 2019, Code Enforcement staff was contacted by Grant Dewey, Executive Director of the WMMI, who believed the WMMI had an exemption to hold events on the property and said that the WMMI had been holding events for more than a decade. The events being held at the WMMI are unrelated to the museum activities and the WMMI does not have a legal non-conforming use that would authorize holding such events.

An Early Assistance meeting was held with Planning and Community Development Department staff and representative(s) from the WMMI on October 10, 2019. The events, not including those events related to the museum, which were being held at the WMMI were classified as a "business event center" which is not an allowed use in the RR-5 zoning district. A business event center would be allowed in commercial zoning districts and as a special use in the forestry and agricultural

zoning districts. An application for a variance of use was not made by the WMMI, which ultimately resulted in a new notice of violation being issued by Code Enforcement on April 4, 2020, to include a violation for operating a business event center.

An executive determination was issued on June 10, 2020, as a result of the WMMI failing to submit a complete variance of use application. A request by the WMMI to appeal the executive determination was received on June 19, 2020. The appeal was heard by the Board of County Commissioners on August 25, 2020 where the Board of County Commissioners upheld the Executive Director's determination but requested that staff continue to work with the applicant to allow a hearing to be scheduled for the event center as well as permitting temporary uses to occur for certain events as the WMMI worked through the variance of use process. Several temporary use permits have been issued to allow the applicant to continue hosting events while completing the variance of use application.

If the variance of use is approved, the applicant will be required to submit and receive approval of a site development plan to initiate the use. The site development plan will need to be substantially consistent with the site plan provided with the variance of use application and will need to provide a more detailed depiction of the proposed use, including landscaping, on-site and off-site parking, and lighting.

F. ANALYSIS

1. Land Development Code Analysis

The applicant is proposing to legalize the existing business event center and to repurpose the existing structures on the property to be used for these events. The subject property is bordered by commercial properties within the City of Colorado Springs to the south and east, commercial and multi-family residential development to the north, as well as Interstate 25 and the United States Air Force Academy to the west. The proposed use is categorized as a "Business Event Center" pursuant to Section 1.15 of the El Paso County Land Development Code (2019). A Business Event Center is defined as:

"A for-profit business whose purpose is to provide a place for people to assemble for events in the nature of, but not limited to, recreational, social, cultural, political, or educational purposes."

The proposed business event center is not a permitted principle use in the RR-5 (Rural Residential) zoning district pursuant to Table 5-1 of the El Paso County Land Development Code (2019).

The applicant has requested that the proposed Business Event Center also include the following as accessory uses to the event center:

- Library
- Store
- Farmers Market
- Agritainment
- Music
- Concerts
- Recreation
- Carnival
- Ranch
- Theater

Per the applicant's letter of intent, without the additional revenue generated from the Business Event Center and associated uses, the Museum would not be able to continue to operate. The letter of intent includes the following statement:

"WMMI also desires to utilize its assets for business center type activities to achieve long term sustainability, to continue servicing our community and to carry on our educational mission. Without the requested variance, the WMMI campus will continue to be underutilized, which will limit our vision and mission; or worse, insure our demise within a few years."

There are several other zoning districts within the County that would allow for the proposed use without the need for approval of a variance of use. The F-5, A-5, and A-35 zoning districts allow for a business event center as a special use while the CC, CR, and CS zoning districts allow for a business event center as a permitted use. The applicant could have chosen to rezone the parcel to a commercial zoning district instead of applying for a variance of use. However, not all of the other accessory uses being requested by the Museum (as listed above) would not be allowed within a commercial zoning district. By comparison, the variance of use application affords applicants the ability to specifically request any combination or variety of land uses for a specific property. Additionally, rezoning the parcel to a commercial zoning district would permit uses with greater potential for impacts to the adjacent roadways than have already been experienced and are further anticipated with the proposed Business Event Center.

The primary potential off-site impacts related to the proposed use include noise and traffic. The property is immediately adjacent to commercial parcels within the jurisdictional boundaries of the City of Colorado Springs to the south and east as well as commercial development within unincorporated El Paso County to the north. Potential noise impacts related to the event center will be of a similar nature to those uses allowed with commercial development. Property zoned RM-30 (Residential Multi-Dwelling) is located adjacent to the property, across North Gate Boulevard to the northeast. The closest residential dwelling unit to the northeast is located approximately 350 feet from the property line of the subject parcel and approximately 750 feet from the nearest structure associated with the business event center. This additional setback is anticipated to help mitigate the additional noise that may be generated as part of the business event center.

The applicant has submitted a traffic study in support of the variance of use request. Please see the Transportation section of this report for information regarding the findings of the traffic study.

The proposed use is compatible and consistent with those commercial uses surrounding the subject parcel and is not inconsistent with the multi-family residential development to the north with the additional setback and buffering.

Should the variance of use be approved, a site development plan will also need to be submitted and approved in order to legalize the use. County review and administrative approval of a site development plan will help ensure that adequate buffers, setbacks, and screening are implemented to further mitigate any potential impacts to the surrounding area. The site development plan review will also include compliance with all applicable aspects of the Land Development Code and the Engineering Criteria Manual, including but not limited to grading and erosion control, water quality, parking, and lighting standards.

2. Zoning Compliance

The RR-5 (Residential Rural) zoning district density and dimensional standards are as follows:

- Minimum zoning district area: 5 acres
- Minimum front, side, and rear yard setback: 25 feet
- Maximum height: 30 feet
- Maximum lot coverage: 25 percent

The existing structures meet the 25-foot setback from all property lines, the maximum height, and lot coverage limitations as required in the RR-5 zoning

district. Should the variance of use request be approved, approval of a site development plan will be required prior to building permit issuance and initiation of the use. Review of the site development plan will include confirmation that all site improvements (existing and proposed) will comply with the dimensional standards included in Chapter 5 as well as the Development Standards in Chapter 6 of the <u>Code</u>.

3. Policy Plan Analysis

Consistency with the <u>El Paso County Policy Plan</u> (1998) is not a required review criterion for a variance of use request. For background, the <u>El Paso County Policy Plan</u> has a dual purpose; it serves as a guiding document concerning broader land use planning issues and provides a framework to tie together the more detailed sub-area elements of the County master plan. Relevant policies are as follows:

Policy 6.1.8 - Encourage incorporating buffers or transitions between areas of varying use or density where possible.

Policy 6.1.11 - Plan and implement land development so that it will be functionally and aesthetically integrated within the context of adjoining properties and uses.

Policy 6.1.15 - Recognize the need for new development and redevelopment to respond to changes in demographic, market and technological conditions.

Policy 6.2.12 - Ensure that proposed zone changes and/or use variances in established neighborhoods are of compatible scale and physical character.

The applicant is proposing to legalize the existing business event center and to repurpose the existing structures on the property to be used for these events. The subject property is bordered by commercial properties within the City of Colorado Springs to the south and east, commercial and multi-family residential development to the north, as well as Interstate 25 and the United States Air Force Academy to the west. The aesthetic nature of the property and scale of development will be consistent with the commercial scale of development on the surrounding properties.

Potential adverse impacts generated by the development include noise and traffic impacts. Please see the Transportation section below for information regarding anticipated traffic impacts. As discussed in the Land Development

Code Analysis section above, potential noise is similar to what would be associated with the surrounding commercial parcels. Additionally, the business event center is approximately 750 feet from the closest multi-family dwelling. Additionally, the applicant's site plan shows that the buildings associated with the use are located primarily on the southwestern portion of the parcel, opposite from the nearby multi-family residential use. That distance provides a buffer between the activities associated with the use and the adjacent residential property. Should the variance of use to allow the business event center be approved, a site development plan must be reviewed and approved prior to issuance of any building permits and continued operation of the use on the parcel. Compliance with the applicable development standards, such as landscaping, parking, and ADA compliance, will be reviewed with the site development plan application.

4. Small Area Plan Analysis

Consistency with the small area plan is not listed as an applicable review criteria for a variance of use. However, for background purposes, the parcel is located within the boundaries of the <u>Black Forest Preservation Plan</u> (1987) and is specifically identified as being within the Northgate Cooperative Area. The Northgate Cooperative area recommends (Executive Summary Page 1):

"Any development should be coordinated with the City of Colorado Springs, since these areas may be subject to annexation."

The City of Colorado Springs Planning and Development and Public Works Departments were each sent a referral for the variance of use request. City of Colorado Springs Public Works met with both the Planning and Community Development Engineering Division as well as the applicant to discuss potential traffic impacts related to the use. The City of Colorado Springs is not requesting annexation of the property at this time and has no outstanding concerns.

The Northgate Cooperative Area includes the following recommendations regarding urban development (page 92):

"Higher density and higher profile uses should be located between the Powers Boulevard alignment and Interstate 25."

"It is anticipated that development within this unit will ultimately include a mix of urban density uses and significant open space."

The <u>Plan</u> recommends urban density in this area of El Paso County. Urban Density Development is defined in the <u>Plan</u> as (page 71):

"Development which typically requires services of an urban nature. For the planning area this ordinarily includes residential parcels less than two- and one-half acres in area, and all but extremely small scale commercial, office and industrial uses."

Based on the above definition, the business event center and associated uses could be considered urban development. The proposed variance of use is consistent with the Black Forest Preservation Plan.

5. Water Master Plan Analysis

Consistency with the <u>El Paso County Water Master Plan</u> (2018) is not a required review criterion for a variance of use request. For background, the <u>Water Master Plan</u> has three main purposes; better understand present conditions of water supply and demand; identify efficiencies that can be achieved; and encourage best practices for water demand management through the comprehensive planning and development review processes. Relevant policies are as follows:

Goal 1.2 – Integrate water and land use planning.

Policy 1.1.1 – Adequate water is a critical factor in facilitating future growth and it is incumbent upon the County to coordinate land use planning with water demand, efficiency and conservation.

The subject parcel is in Region 1 of the <u>El Paso County Water Master Plan</u> and is served by an individual domestic well (permit no. 99064). Should the parcel be annexed into the City of Colorado Springs in the future, the owner may negotiate an extension of Colorado Springs infrastructure, to include water, with the annexation agreement.

The <u>Plan</u> does not include information for individual wells and instead focuses on centralized water providers. For informational purposes, Region 1 has a current water supply for central water providers of 99,001-acre feet per year and a current demand of 83,622-acre feet per year. The 2040 water supply is projected to be 119,001-acre feet per year and the projected demand is 111,086-acre feet. The 2060 water supply is projected to be 139,001-acre feet per year, whereas the demand is anticipated to be 138,453-acre feet per year; therefore, there is projected to be a surplus supply of water for central water providers in this region

of the County. A finding of water sufficiency is not required with a variance of use application.

6. Other Master Plan Elements

The <u>El Paso County Wildlife Habitat Descriptors</u> (1996) identifies the parcels as having a high wildlife impact potential. There is known habitat on the subject property for the Preble's mouse, an endangered species. The applicant received a clearance letter from the United States Fish and Wildlife Service identifying that the development will not result in an impact to the Preble's habitat provided the applicant utilizes temporary fencing to restrict event activities from entering the areas adjacent to Smith Creek.

The <u>Master Plan for Mineral Extraction</u> (1996) identifies potential stream terrace and upland deposits in the area of the subject parcels. A mineral rights certification was prepared by the applicant indicating that, upon researching the records of El Paso County, no severed mineral rights exist.

<u>The El Paso County Parks Master Plan</u> (2013) does not identify any parks or trails on the subject parcel.

Please see the Transportation section below for information regarding conformance with the El Paso County 2016 Major Transportation Corridors Plan Update (MTCP).

G. PHYSICAL SITE CHARACTERISTICS

1. Hazards

The property is encumbered by floodplain. Please see the Floodplain section below for additional information.

2. Wildlife

The El Paso County Wildlife Habitat Descriptors (1996) identifies the parcels as having a high wildlife impact potential.

3. Floodplain

As shown on FEMA Flood Insurance Rate Map (FIRM) panel number 08041C0290G, effective December 7, 2018, a portion of the subject property is located within Zone A 100-year floodplain, without studied base flood elevations. The floodplain follows the Smith Creek drainageway, which flows through the site from east to west.

4. Drainage and Erosion

The subject parcel is located mostly within the Smith Creek drainage basin, which was studied in 1996. A small portion of the parcel, along the south edge, is in the Monument Branch drainage basin. Drainage and bridge fees are not required with variance of use applications. Site runoff drains into Smith Creek, which outfalls into Monument Creek and ultimately into Fountain Creek.

No drainage report was submitted with the variance of use application since no site disturbance or construction is currently proposed. A drainage report will be required along with a site development plan prior to construction of any significant improvements requiring those documents in the future.

The Letter of Intent submitted for the variance of use states that no permanent structures will be placed in the floodplain or wetlands, and temporary fencing and barriers will be used during events to protect these areas.

An erosion and stormwater quality control permit (ESQCP), a grading and erosion control plan, a financial assurance estimate (FAE), and a stormwater management plan (SWMP) will be required, according to County criteria, prior to any significant site disturbances in the future.

5. Transportation

The Western Museum of Mining and Industry is located immediately southeast of the I-25 and North Gate Boulevard interchange. A single access drive to the site exists directly from North Gate Boulevard, classified as a Principal Arterial County road at the time of staff report preparation. El Paso County Department of Public Works (DPW) is in the process of transferring North Gate Boulevard right-of-way ownership (and maintenance responsibility) to the City of Colorado Springs pending closing of the real estate transaction.

A traffic impact study (TIS), dated August 13, 2021, was provided with the variance of use submittal. The TIS evaluates trip generation and identifies traffic mitigation strategies for various sizes of events, based on the number of visitors. The TIS categorizes events as small, medium, and large, corresponding to increasing levels of mitigation. Small events have 125 to 250 daily visitors, medium events have 251 to 1,250 visitors, and large events have 1,250 to 1,750 visitors in the TIS analysis. Parking management, including off-site parking, and traffic control, including turn-movement restrictions are addressed for each event size.

Conformance with the MTCP is not a concern with this proposed variance of use, as addressed in the TIS. Traffic generation (for events up to the large size described in the TIS) does not raise concerns regarding the capacity of roads impacted by the traffic from uses allowed by the proposed variance; however, operations of the access drive and intersections adjacent to the site are of concern with events medium and larger in size, as reflected in the recommended conditions of approval below. No offsite improvements requiring financial contribution or construction by WMMI have been identified by the TIS consultant, City of Colorado Springs, Colorado Department of Transportation (CDOT), or County staff.

The City, CDOT, and County staffs have collaborated to provide several recommended conditions of approval, provided below, working with WMMI's staff and consultants to identify acceptable allowances and limitations of the variance of use for events of various sizes. In general, daily operations of the museum are not of concern; small events are of minor concern regarding onsite traffic control and parking; medium-size events are of some concern regarding left turns to and from North Gate Boulevard, traffic control, and parking; and large events raise those concerns previously stated as well as concerns about additional potential offsite traffic impacts. Submittals of certain items to the City, CDOT, and the County for medium and large events are required in the proposed conditions of approval; however, the intent of the variance of use approval is to limit submittals and reviews to event sizes that have been identified as causing concerns, utilizing the TIS baselines provided.

H. SERVICES

1. Water

Water is provided by an individual permitted domestic well.

2. Sanitation

Wastewater is provided by a permitted onsite wastewater treatment system (OWTS) (permit no. 109029-A). The proposed business event center anticipates primarily utilizing portable toilets during events.

3. Emergency Services

The property is within the Donald Wescott Fire Northern Subdistrict Fire Protection District. The District was sent a referral and did not provide a response.

4. Utilities

Colorado Springs Utilities provides natural gas and electrical service to the subject property.

5. Metropolitan Districts

The subject parcel is not located within a metropolitan district.

6. Parks/Trails

Land dedication and fees in lieu of park land dedication are not required for a variance of use application.

7. Schools

Land dedication and fees in lieu of school land dedication are not required for a variance of use application.

I. APPLICABLE RESOLUTIONS

Approval Page 51 Disapproval Page 52

J. STATUS OF MAJOR ISSUES

There are no major outstanding issues.

K. RECOMMENDED CONDITIONS AND NOTATIONS

Should the Planning Commission find that the request meets the criteria for approval outlined in Section 5.3.4 of the El Paso County Land Development Code (2019), staff recommends the following conditions and notations:

CONDITIONS

- 1. The applicant shall apply for and receive approval of a commercial site development plan within six (6) months of variance of use approval by the Board of County Commissioners. The deadline may be extended by the PCD Director, at his or her discretion, if the Director finds that the applicant has made a good faith effort to secure such approval. The site development plan application shall include, but may not be limited to the following information:
 - a. Site development plan drawings;
 - b. Lighting plans and detailed specifications, including plans and specifications for temporary lighting, as applicable; and
 - c. Sign plans, if signage is proposed.
- 2. Any signage must be approved by the El Paso County Planning and Community Development Department in accordance with Chapter 6 of the El Paso County

- Land Development Code pursuant to submittal of a separate application for a sign permit.
- Site lighting, including temporary lighting, will be limited to that shown on the site development plan. All light fixtures shall be directional and positioned so that the light sources are concealed and fully shielded from adjacent properties and public roadways.
- 4. Operations shall comply with the County Noise Ordinance. If complaints occur, the County may require that the Applicant conduct additional testing to determine noise levels associated with site activities. If noise complaints are received by the County and it is determined that the noise generated from the site is in violation of the County Noise Ordinance, then the County may require changes to the hours of operation and/or require installation of noise controls to achieve acceptable levels as defined in the County Noise Ordinance.
- 5. The applicant shall comply with federal and state laws, regulations, ordinances, review and permit requirements of applicable agencies including, but not limited to: Colorado Parks and Wildlife, Colorado Department of Transportation (CDOT), Colorado Department of Public Health and Environment, State Water Engineer's Office, United States Army Corps of Engineers (USACOE), Environmental Protection Agency, FEMA, and the United States Fish and Wildlife Service regarding the Endangered Species Act, particularly as it relates to the Preble's Meadow Jumping Mouse as a listed threatened species.
- 6. Any coordination and/or action required by the United States Fish and Wildlife Service or Colorado Parks and Wildlife which may be necessary to address the avoidance or mitigation of impacts of any current or future federally listed or locally sensitive species shall be considered binding. Copies and/or written notice of all documented coordination and/or required action shall be provided to the Planning and Community Development Department within 30 days of receipt by the applicant.
- 7. Hours of operation shall be limited to the following times, unless otherwise approved on a specific event basis by the Executive Director of the Planning and Community Development Department: WMMI daily operations 9:00am to 4:00pm, Monday to Saturday; business event center events 8:00am to 10:00pm, Friday to Sunday.
- 8. For any event anticipated to have more than 250 daily visitors, traffic control shall be provided to temporarily close the westbound to southbound left turn lane at the site access during the event. This will require CDOT approval by way of a Special Use Permit for each such event. The State Patrol shall be notified via a Special Event application. The event information shall be submitted to the City of Colorado Springs and CDOT no later than 28 days prior to the proposed event.**

- 9. For any event anticipated to have more than 1,250 daily visitors or more than 250 vehicles onsite at one time, the previous condition applies, and the applicant shall provide event information to the El Paso County Planning and Community Development Department, the City of Colorado Springs Public Works Department, and CDOT for determination of any required mitigation. The event information shall be submitted no later than 28 days prior to the proposed event.** Event traffic control and parking management may be required, generally based on the recommendations in the WMMI Variance of Use Transportation Memorandum dated August 13, 2021, as amended and accepted by the El Paso County ECM Administrator.
- 10. A traffic management plan may be required by El Paso County, the City of Colorado Springs, and/or CDOT for any event anticipated to have more than 1,500 daily visitors or more than 250 vehicles onsite, based upon the event information provided pursuant to Condition No. 9. If a traffic management plan is required, off-site parking and shuttle requirements and traffic control on North Gate Boulevard shall be addressed. The event information for this size of event shall be submitted to the El Paso County Planning and Community Development Department for review and distribution no later than 42 days prior to the proposed event.**
- 11. Temporary Use approval may be required for any event anticipated to have more than 1,750 visitors. A supplementary Transportation Memorandum may be required for an event of this size. Event information shall be submitted to the El Paso County Planning and Community Development Department for review and distribution no later than 60 days prior to the proposed event.**
- 12. An updated Transportation Memorandum may be required for any large event (1,250 or more visitors) occurring more than three years after the date of approval of this Variance of Use application, and additional updates may be required in the future per El Paso County Engineering Criteria Manual (ECM) requirements, as amended.
 - * If applicable for construction activities
 - ** The required review timelines identified in these conditions of approval are provided based on typical review turnaround times. El Paso County is not responsible for events that may be cancelled or delayed due to the length of review and resubmittal timelines. The applicant is encouraged to begin coordination with each of the applicable review and permitting agencies several months in advance of the identified review timelines in order to avoid cancellation or delay of events.

NOTATIONS

1. Variance of use approval includes conditions of approval and the accompanying site plan and elevation drawings. No substantial expansion, enlargement,

intensification or modification shall be allowed except upon reevaluation and public hearing as specified in the <u>El Paso County Land Development Code</u>.

- 2. The Board of County Commissioners may consider revocation and/or suspension if zoning regulations and/or variance of use conditions/standards are being violated, preceded by notice and public hearing.
- If the variance of use is discontinued or abandoned for two (2) years or longer, the variance of use shall be deemed abandoned and of no further force and effect.
- 4. The City of Colorado Springs recommends that WMMI dedicate the 55 feet of right-of-way reserved on the Mining Museum Subdivision No. 1 plat to the City.

L. PUBLIC COMMENT AND NOTICE

The Planning and Community Development Department notified nine (9) adjoining property owners on October 14, 2021, for the Planning Commission meeting. Responses will be provided at the hearing.

M. ATTACHMENTS

Vicinity Map
Letter of Intent
Site Plan
US Fish & Wildlife Clearance Letter
Well Permit

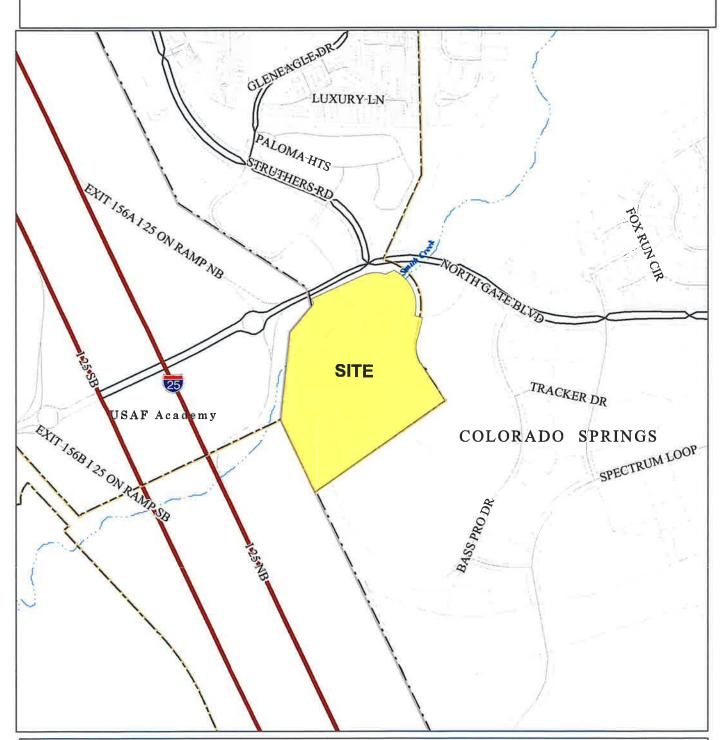
El Paso County Parcel Information

NAME 620 WESTERN MU File Name:

VA-20-004

Zone Map No. -

Date: October 14, 2021



Please report any parcel discrepancies to: El Paso County Assessor 1675 W. Garden of the Gods Rd. Colorado Springs, CO 80907 (719) 520-6600



COPYRIGHT 2018 by the Board of County Commissioners, El Paso County, Colorado. All rights reserved. No part of this document or data contained hereon may be reproduced; used to prepare derivative products; or distributed without the specific written approval of the Board of County Commissioners. El Paso County, Colorado. This document was prepared from the bedta available at the time of printing. El Paso County, Colorado, makes no claim as to the completeness or accuracy of the data contained hereon

August 21, 2020

Revised: November 20, 2020 Revised: February 16, 2021 Revised: May 14, 2021 **Revised: August 16, 2021**

El Paso County Planning and Community Development 2880 International Circle Colorado Springs, CO 80910

RE: Letter of Intent – Variance of Use Application for a Proposed Business Event Center* at 225 North Gate Blvd., Colorado Springs, CO 80921

Parcel No. 6207200017 (plat no. 4835)

Variance of Use (VA204)

The Western Museum of Mining & Industry (WMMI) owns the property at the referenced address. This site consists of 28.39 acres and is zoned RR-5 (Residential Rural). On behalf of WMMI, a 501c3 nonprofit, I respectfully request your consideration to allow WMMI to hold business center activities on the referenced site, in other words, grant WMMI a Variance of Use. Please refer to the information below.

The structures existing on the site are listed on the site map key; there is a dirt/gravel driveway providing access from North Gate Blvd. These structures lie within the 28.39 acre parcel. WMMI intends to use the campus for activities such as: community events, museum events, rental spaces, educational tours, serving clubs, private parties, and other activities allowed as a business event center.

We also request that the following, pre-existing "principal uses" be included in this variance: museum, theater, library, store, seasonal produce, agritainment, music concerts, recreation, carnivals and ranch. *Please see Table 5.1, Principal Uses, from the EPC Land Development Code.

Per El Paso County Use ad Dimensional Standards Section 5.3.4c the following criteria may be considered for approving variance of use:

- The strict application of any of the provisions of this Code would result in peculiar and exceptional practical difficulties or undue hardship.
- The proposed use is compatible with the surrounding area, harmonious with the character of the neighborhood, not detrimental to the health, safety, or welfare of the inhabitants of the area and County;
- The proposed use will be able to meet air, water odor or noise standards established by County, State or Federal regulations during construction and upon completion of the project;
- The proposed use will comply with all applicable requirements of this Code and all applicable County, State and Federal regulations;
- The proposed use will not adversely affect wildlife or wetlands;
- The applicant has addressed all off-site impacts;

- The site plan for the proposed variance of use will provide for adequate parking, traffic circulation, open space, fencing, screening, and landscaping; and/or El Paso County, Colorado Land Development Code Use and Dimensional Standards.
- Sewer, water, storm water drainage fire protection, and roads will be available and adequate to serve the needs of the proposed variance of use as designed and existing.

These criteria are addressed as follows:

- Since WMMI is currently zoned RR5, the strict application of the code would result in significant reduction in beneficial community activities and undue financial hardship due to loss of revenue for operations. For example, if WMMI were not allowed to continue long standing operations/activities such as our museum, theater, library, gift shop, seasonal produce, agritainment, music concerts, and ranch, then we would be headed for closure. Therefore, we need these "principal uses" included in our variance. WMMI also desires to utilize its assets for business center type activities to achieve long term sustainability, to continue servicing our community and to carry on our educational mission. Without the requested variance, the WMMI campus will continue to be underutilized, which will limit our vision and mission; or worse, insure our demise within a few years.
- The proposed use is compatible with the surrounding area and harmonious with the character of the setting and situation. In fact, WMMI contributes to the thriving tourist industry in El Paso County, and by extension, helps support the many local hotels, restaurants, and small business in our area. WMMI events rarely have any noise producing activities such as band concerts. Other event organizers orient their layout to direct the noise to be harmonious with neighbors and they measure the sound/noise level to comply with County ordinance.
- There will not be any activities within or around the venue that would result in air or water contamination or odor. Any music or noise from within or around the venue will be monitored and during a limited timeframe so not to be bothersome to surrounding neighbors.
- The proposed use will comply with all applicable requirements within this code as well as state and federal regulations that apply. Since Smith Creek traverses our property, the WMMI campus contains a floodplain and has suspected Preble Mouse habitat; however, these areas have been "pre-disturbed" since the 1880's by the Reynolds Ranch / Farm and other operations consistently during those 130 years. Our activities are very low impact (no digging) and usually very temporary (4 to 72 hours). Any activity in the floodplain or the possible habitat is usually light pedestrian traffic, specifically on our existing dirt roads or paths.
- The proposed use will not adversely affect wildlife or wetlands. The venue will be on the Owner's parcel, which is inclusive of over 28 acres. The Owner's will ensure that all trash and debris resulting from any event are collected and disposed of properly.
- There are no known off-site impacts. As discussed above, due to the commercial nature of the area surrounding neighbors will not be impacted. The nearest residential housing is more than 1000ft from our main event field/area. In addition, those apartments are separated from the venue by a thick hedge of tall trees and by the "noise" on North Gate Blvd.
- The site plan includes adequate parking and traffic circulation. Our parking lot (M) provides 2 handicap accessible spaces as well as 36 regular spaces. The proposed parking areas will be more than adequate to accommodate the facility's needs most of the time. In general, the attendance at WMMI events is 125-600 people per day or less than 100 people per hour which translates to approx. 250 people on site at the same time. A few events have about 600 to 1250

people per day or approx. 150 people per hour. At peak times, the attendance could be 400-500 people on site at once. When we (WMMI & event organizer) predict large attendance numbers (>1250 per day), then the event organizer arranges off-site parking and perhaps a shuttle system as appropriate. WMMI and Organizers have existing relationships and parking arrangements with several neighboring businesses. For most events, especially larger events, we set up "one way" traffic through the property (enter from North Gate, loop around the property, then make a right turn "only" onto North Gate). Please see the attached table for a list of parking areas and capacities. Special note: most calculations use a factor of 2.5 people per vehicle, however, our family type events average 3.0 people per vehicle which equates to fewer vehicles.

An onsite wastewater system (OTWS) exists to accommodate the wastewater demand resulting
from the activities and will supplemented by portable toilets as needed. Our operations use
water from our well (permit #109029-A). The events do not require WMMI water, or the event
organizers bring their own water sources. Existing storm water management practices and
systems will be utilized to prevent erosion or sediment issues. First responders have clear
access to the campus and the existing structures on site.

Additional Information:

- A site map has been included which shows the creek and floodplain boundaries. Smith Creek and two small ponds are shown on the map, plus the FEMA floodplain boundaries are outlined as determined by FWS.
- The dimensions, general shape and capacity of the event parking areas are included as individual sketches and also shown on the site map. The car capacity of each parking area was determined using the El Paso County Land Development Code (effective 12/12/17).
- Our septic tanks and leach field are located east of the main museum building and have been shown and labelled on a site map which is included in the documents. No building, parking or disturbance occurs in the leach field area as described by the Health Department. FYI, our leach field lays on a gentle slope which is not conducive for parking.
- We spoke with the Water Division 2, District 10 commissioner (Doug Hollister) and deputy commissioner (Jacob Olson) about our situation. Both confirmed that no change is needed for our events and operations. Our well permit allows for our residential and commercial buildings and limited irrigation as well. WMMI water rights have been adjudicated appropriately.
- Our properly permitted well is already regulated by Colorado Department of Public Health and Environment (CDPHE) and is tested weekly and is treated as necessary by a licensed commercial contractor. As confirmed by the Water District 10 Deputy Commissioner, our water service is appropriate and properly operated.
- Our onsite wastewater treatment system (OWTS) is inspected and cleaned annually by a local commercial contractor. In 2020 the main pump was replaced, by a professional contractor, with a properly sized new pump unit.
- The leach field or soil treatment area for the OWTS is located East South East of the main museum building. We do not allow parking or building on the soil treatment area which is shown on one of the uploaded site maps.
- We will continue to contact and work with the El Paso County Health Department for our special event permits and food service permits/licenses for our events or activities. We require any visiting food vendors to be permitted and/or licensed by the County/City.

General/LOI/Site Plan -Notes on Comments

- 1. Resolved
- 2. a. We no longer have access (ingress/egress) to the East since the Scholl property in under contract. The new owner, developer, Continental Properties may or may not allow WMMI access, therefore, at this time we will not plan on having access to the East (as we did before El Paso County changed the ROW of North Gate Blvd. which eliminated our East entry/exit.)
- 2. b. Resolved
- 2. c. Resolved at this time, no additional construction is occurring.
- 2.d. The floodplain and potential wetlands will be shown on a site map. No permanent structures will be placed or built in those areas. Temporary fencing or barriers will be used during events to protect and minimize activity in these areas of the property.
- 2.e. Regarding "one way" options for vehicle traffic, WMMI sets up a one-way loop on the campus to minimize car conflicts and maximize safety for visitors and staff. We will not plan to use our former East Exit since that option is currently unavailable. Perhaps in the future, the new adjacent owner to the East will allow that option.

<u>Transportation/Traffic Impact Study (TIS)</u>

- 1. Resolved
- 2. The level of TIS was discussed with the County traffic engineer and PCD.
- 2. a. CDOT has no concern or interest in the WMMI existing access. Over the years and several CDOT projects adjacent to our property (entry), CDOT has not approached WMMI or expressed concern about our pre-existing driveway.
- 2. b. During events the proposed traffic is managed by a parking team which directs the one-way loop and sets up a "right turn only" exit onto North Gate Blvd. This arrangement has been successful and safe for our visitors and local drivers.
- 3. Resolved
- 4. TIS was discussed with County and other interested parties.
- 5. Reference provided was utilized for parking, planning, managing, and discussing traffic. Please see the TIS memorandum from LSC Transportation which is uploaded into the EDARP system.

End of criteria for the Variance of Use application

What follows are possible future requirements prior to site development or construction, which would be included in a typical Site Development Plan. WMMI has no current plans for new construction or site development since WMMI does not have the financial resources for these requirements nor the costs of construction.

Drainage/Grading and Erosion Control/Stormwater Management

- 1. NA (no construction)
- 2. NA (no construction)
- 3. NA (no construction)

Recommended (Draft) Conditions of Approval

WMMI has no intention or resources for site development, therefore, our answers reflect that position.

- 1. a. OK when the time comes, TBD
- 1. b. NA (no construction)
- 1. c. OK when the time comes, TBD
- 1. d. NA (no construction)
- 1. e. NA (no construction)
- 1. f. NA (no construction)
- 1. g. NA (no construction)
- 1. h. OK when the time comes, TBD
- 1. i. OK when the time comes, TBD
- 1. j. NA (no construction)
- 1. k. OK when the time comes, TBD
- 1. I. NA (no construction)
- 1. m. NA (no construction)
- 2. OK
- 3. OK
- 4. OK
- 5. OK
- 6. OK
- 7. Hours of Operation WMMI 9:00 am to 4:00 pm Monday to Saturday (currently)
- 8. Hours of Operation Events 8:00 am to 10:00 pm Friday to Sunday (usually)
- 9. Traffic Management Plan Detailed plan is uploaded in the system. In general, when we (WMMI & event organizer) predict large attendance numbers, then the event organizer arranges off-site parking and perhaps a shuttle system as appropriate. For most events we set up "one way" traffic through the property (enter from North Gate, loop around the property, then make a right turn "only" onto North Gate).

10.Traffic Impact Study – modified intermediate level TIS. Study was done by LSC Transportation and is provided as part of the application. In response to a conversation between the County, City and CDOT traffic engineers regarding the Traffic Impact Study (TIS) level and components we will submit comments in our application and/or letter of intent (LOI). While there were not requirements, we are striving to predict and answer their questions.

Thank you for your consideration and please do not hesitate to contact me with questions. We look forward to an approval of our application for a Variance of Use (VA204). Kind regards,

Grant Dewey
Executive Director
Western Museum of Mining & Industry
501.c.3



Western Museum of Mining & Industry (WMMI)

WMMI parking and traffic management plans (3.1)

Please read these comments about our packet of information (Summary table and KEY; plus site map overlays) about our campus parking locations and capacities. Our parking areas are dirt (road base) surfaces or open fields (pre-disturbed by 120 years of activity). While we use a combination of temporary "barriers" and "permanent" fences to define the parking lots, they also have natural limits like hill sides. The packet includes a series of overlays to show general location and shape of the areas, dimensions and capacities, and orientation within our natural & man-made surroundings. The site maps show our many out-buildings, few roadways and natural features. The summary table (3.1) lists the buildings and parking areas with information about them such as: dimensions, names, labels and more. We trust this packet will provide sufficient information to meet your needs to recommend approval.

Packet includes:

Vicinity Map / General location (showing boundaries, neighbors, roads, etc.)

Explanation of parking and traffic management plan

Satellite plan view of site; floodplain, creek, septic, parking (with scale)

Summary Table 3.1 of WMMI Campus Layout (buildings, lots)

Sketch 1 - Campus layout

Sketch 2 – Dimensions and capacity of parking areas (M & O)

Sketch 3 – Dimensions and capacity of parking areas (Q & L)

Sketch 4 – Dimensions and capacity of parking areas (P & N)

Sketch 5 – General event traffic flow on campus

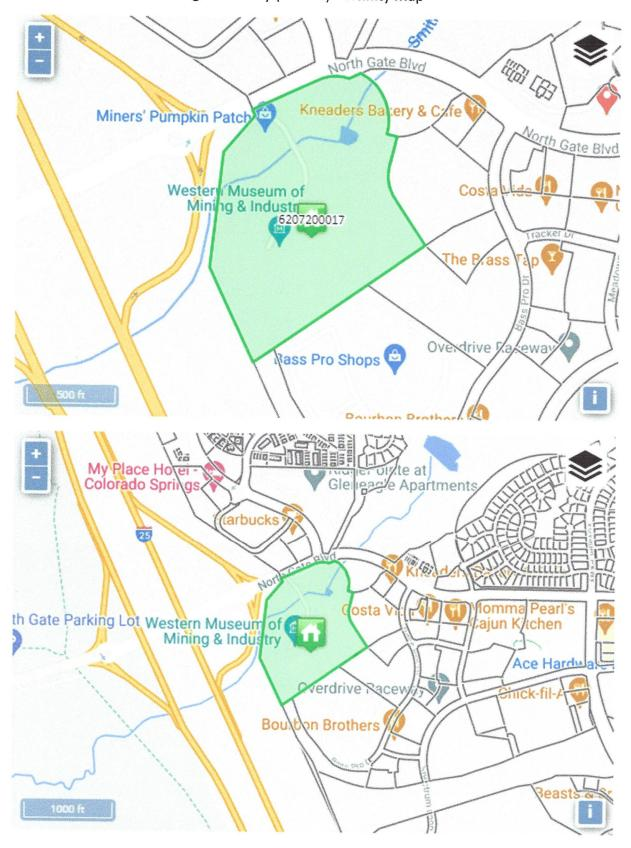
Sketch 6 – Existing entry and exit traffic plan

Sketch 7 - Enlarged/Detailed entry & exit plan

225 North Gate Blvd., Colorado Springs, CO 80921 Main: 719.488.0880 Toll Free: 800.752.6558 www.wmmi.org



Western Museum of Mining & Industry (WMMI) - Vicinity Map



WMMI parking and traffic management plans (3.1)

The WMMI campus has 6 parking areas (lots) listed as "L, M, N, O, P, Q" on the master key or summary table. In a crude or rough sense, we have upper and lower portions of our campus. The upper portion, be it, parking or buildings, is rarely active or available to the public. For daily operations of the Museum and Reynolds Ranch House, parking areas L and M are utilized and easily handle our small daily volume of staff and visitors. For events of various sizes, we employ the parking areas in a rough sequence or grouping depending on the number of vehicles. Phase one (A) of parking would be areas L, M and Q which have a total capacity of 108 spots. Phase two (B) of parking would be area O which has a capacity of 60 spots. Phase three (C) of parking would be areas N and P which have a total capacity of 102 spots. Therefore, all 6 parking areas have a combined capacity of 270 spots.

For our routine operations, which includes school groups, local visitors and tourists, WMMI uses phase one (A) of parking plans. This first phase also handles the vast majority of our private events, such as weddings, business parties, space rentals, etc. Phase one (A) and phase two (B) accommodate our own public activities and events such as Family Days, Demo Days or Miners' Pumpkin Patch. Only a few events, usually outside vendor events, require all 3 phases of parking (A, B, C). A couple of examples of these public, vendor/renter organized events include: Celtic Fest and Oktober Fest. These event names and examples are provided ONLY as samples, in no way, do they represent all activities or possible future events, since it would be pointless to attempt predicting the future, especially with Covid 19.

Our parking plans and phases are managed by a group of parking attendants, signs & cones, portable barriers and temporary fencing. For the majority of the events/activities (especially phase two (B)), we conduct a one-way loop traffic pattern around the lower campus. We also encourage right turn only entry and exit on North Gate Blvd. This is accomplished using attendants, signs and cones at critical points along the path of travel.

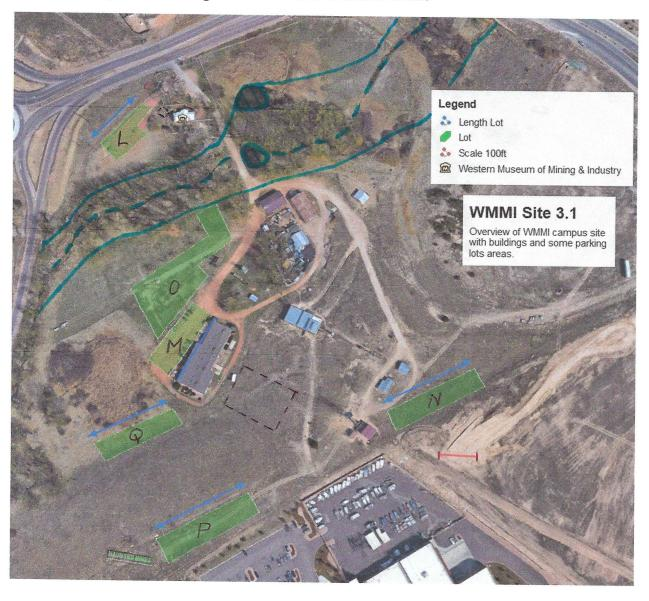
If an event's attendance, vehicle volume, is predicted to exceed the campus parking capacity (or for other reasons), then off-site parking will be arranged with other nearby locations such as Bass Pro Shop, Boot Barn or Discovery Canyon Campus. WMMI and/or vendor (organizer) will have a written arrangement/agreements with these businesses/organizations. Depending on the location, customers may be able to walk (without crossing a roadway) or a shuttle service will be arranged/provided. WMMI and most event organizers already have connections, experience and resources to accomplish parking arrangements as needed.

Special notes:

Public School Districts already design and suggest "right turn only or limited left turn" routes of travel for their buses. WMMI will encourage school vehicles, tour buses and shuttles to use "right turn" entry and exit for their visits.

Without placing limitations, WMMI intends to hold events which may utilize parking phases one (A) and phase two (B) of vehicle volumes (less than 249 spots) usually over the course of the event time period. As mentioned before, we predict that most activities will only need phase one (A) for parking and the vehicle traffic will be insignificant to local roadways (background noise in traffic volume). Regarding number and frequency of activities, we hope to be available to the public year-round, however, most likely the warmer months of May to October will be requested. Whether private or public, most activities will be on weekends (Fri, Sat, Sun) and will be "smaller" with a few dozen vehicles and perhaps a couple hundred people on property over the course of several hours.

WMMI Campus - Parking Areas - Green shaded areas



Floodplain Limits

Creek Bed

Septic Field

Length (ft) Lot # of Cars L 169 24 M 196 38 N 254 50 0 NA 60 P 260 52 Q 228 46

Scale (red) 100 ft



WMMI Campus Layout - Summary Table 3.1 — Variance for Business Event Center

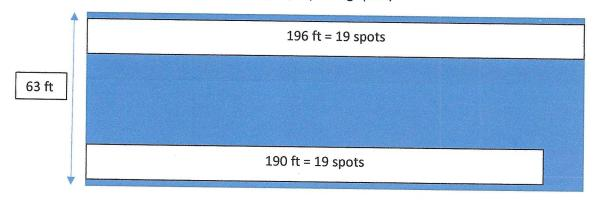
Key

Item	Name	Dimension – Area	Notes	Setback
A +	Reynolds Ranch House	2000 sf	Historic site, under renovation (RRH)	110 ft
B +	Bunk Houses (2)	200 sf	Historic, education, tour	225 ft
C +	Hay Barn	2280 sf (60x38)	Education, rental space	320 ft
D +	Milk Barn	2730 sf (72x38)	Maintenance, storage	240 ft
E +	Ore Mill	864 sf (24x36)	Storage, rental space	280 ft
F +	Air Shed	300 sf (20x15)	Storage, maintenance	430 ft
G+	Museum	12000 sf	Education, Museum	350 ft
H +	Blacksmith shop	400 sf	Education	115 ft
l +	Hoist house	400 sf	Education	105 ft
J +	Burro Barn	500 sf	Storage	110 ft
K +	Stamp Mill	3000 sf	Education	255 ft
X +	Cell, Hoist Bldg.	900 sf	Storage, cell tower equipment	40 ft
			, and a second	10 10
L	Parking Area, NW	63x169 ft	Gravel, for RRH and events, T posts	24
M	Parking Area, central	196x63 ft	Gravel, for Museum, stop blocks	38
N	Parking Area, SE	254x75 ft	Grass, upper SE corner, T posts	50
0	Parking Area, central	210x75 & 120x75 ft	Grass, main field, lower, T posts	60
Р	Parking Area, south	260x69 ft	Grass, upper south ridge, T posts	52
Q	Parking Area, south	228x72 ft	Grass, south field, lower, T posts	46
R			, , , , , , , , , , , , , , , , , , , ,	TO
S				
Т				
U		And the second of the second o		

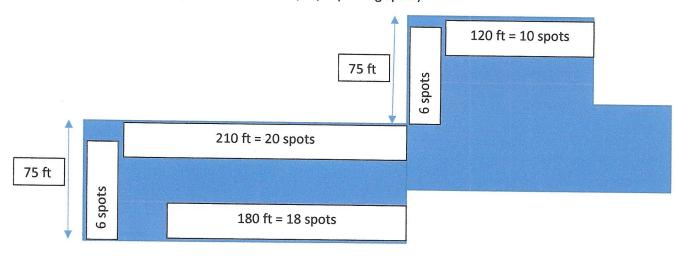
+	Existin	g building
45	Parking	g area car capacity
	Arrayal San one security (Arrayal San Oscillatoria)	Building outline (and dirt roads)
		Parking area outline

WMMI parking lots – Lower Campus

Lot M - Museum Parking Lot (2 way and 2 rows) - (38 parking spots)

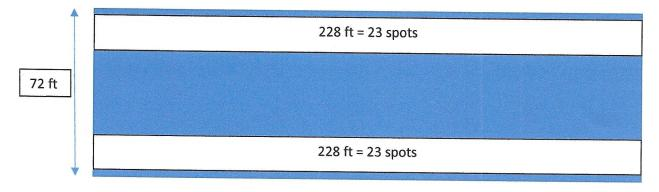


Lot O – Main Field Lot (1 way and partial 2 rows) – (60 parking spots)

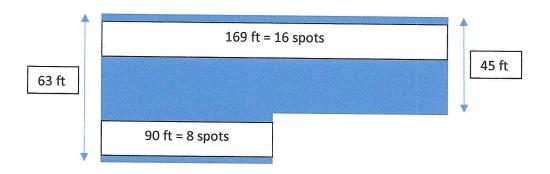


WMMI parking lots – Lower Campus

Lot Q – South Field Lot (2 way and 2 rows) – (46 parking spots)

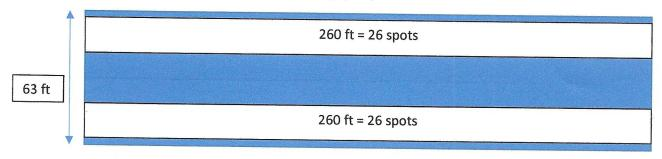


Lot L – Reynolds Ranch House Lot (2 way and partial 2 rows) – (24 parking spots)

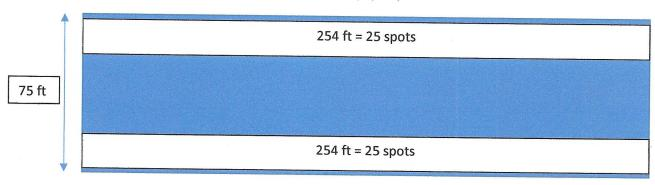


WMMI parking lots – UPPER Campus

Lot P – South Ridge Lot (2 way and 2 rows) – (52 parking spots)



Lot N - South East Field Lot (2 way and 2 rows) - (50 parking spots)



Lot? - X Field Lot (2 way and 2 rows) - (xx parking spots)
End

Western Museum of Mining & Industry (WMMI) **Event traffic flow** – Medium / Large Events



WMMI Entry Traffic Flow and Control Plan

For Events of More than <u>////</u> vehicles



Traffic Flow Direction

Traffic Control Cones

Traffic Direction Signs

Traffic Control Personnel X

RRH MORTH GATE BLVD. WMM1-ENTRY EXIT -34



United States Department of the Interior

FISH AND WILDLIFE SERVICE 134 Union Boulevard, Suite 670 Lakewood, Colorado 80228 FISH & WILDLIFE SERVICE

In Reply Refer to: FWS/IR05/IR07/COFO

TAILS: 06E24000-2020-TA-0084

November 10, 2020

Mr. Grant Dewey Executive Director Western Museum of Mining and Industry 225 North Gate Boulevard Colorado Springs, Colorado 80921

Subject: ESA Consultation for Museum Events at the Western Museum of Mining and Industry, El Paso County, Colorado

Dear Mr. Dewey:

The U.S. Fish and Wildlife Service (Service) received your email on October 23, 2020, for the Western Museum of Mining and Industry's proposed events on their property in El Paso County, Colorado. Your email requested concurrence with your determination that the proposed project would not result in incidental take of the federally threatened Preble's meadow jumping mouse (*Zapus hudsonius preblei*) and its critical habitat. These comments have been prepared under the authority of the Endangered Species Act of 1973, as amended (16 U.S.C 1531 *et. seq.*).

The proposed action involves the continued hosting of museum events on the 28-acre campus at the Western Museum of Mining and Industry. Outdoor events will use the existing roads and picnic areas that are present on the site. The proposed project will not result in additional ground disturbances, and no roads or structures will be constructed. Temporary fencing will be used to restrict event activities from entering the adjacent areas along Smith Creek, which contains habitat for the Preble's mouse.

Based on the information provided in your email and the site maps that you provided, the Service agrees with your determination that the proposed project would not result in incidental take of the Preble's mouse and its critical habitat.

INTERIOR REGION 5
MISSOURI BASIN

INTERIOR REGION 7
UPPER COLORADO RIVER BASIN

Kansas, Montana*, Nebraska, North Dakota, South Dakota

COLORADO, NEW MEXICO, UTAH, WYOMING

We appreciate your efforts to ensure the conservation of threatened and endangered species. If you have questions or comments related to this project, please contact Leslie Ellwood of this office at 303-236-4747.

Sincerely,

Liisa Schmoele

Assistant Field Supervisor

frian M. Dunnele

Colorado Field Office - Lakewood

Reference: Projects\Western Museum of Mining_Clearance Letter_FWS concur

THIS ORM MUST BE SURMITTED. WITHIN 60 DAYS OF COMPLETION OF THE WORK DESCRIBED HERE-ON. TYPE OR PRINT IN BLACK INK

ARROS.

COLORADO DIVISION OF WATER RESOURCES

1313 Sherman Street Room 818 Denver, Colorado 80203

WELL COMPLETION AND PUMP INSTALLATION REPORT PERMIT NUMBER 109029-A

JATEL	J. F	
WATER		
State 9	010 1010	1012

WELLOWNER Gestern Museum of Mining & Industry NW % of the ____ NW % of Sec. 7 ______. 1025 Northgate Rd. Colorado Springs, Colo. 80908 T 12 S R 66 W 6th P.M. **ADDRESS** October 2 , 19 28 HOLE DIAMETER DATE COMPLETED 10 in from 9 ... to <u>45</u> . ft. **WELL LOG** Water 7 in from 45 to 200 ft Loc. From To Type and Color of Material in from ____ ft. () top soil DRILLING METHOD Cable tool 45 1 sand & clay in layers CASING RECORD: Plain Casing with water 45 1.00 hardpacked sand & clay Size 3" & kind steel from Q to 48 ft. 100 200 sandstone & clay in layers x 5" & kind ___PVC __from __30__to _100__ft. Size $5^{\prime\prime}$ & kind PVC from 190 to 200 ft. Size Perforated Casing Size 5" & kind PVC from 100 to 190 ft. & kind ____ ft. Size & kind ____ to ____ ft. Size GROUTING RECORD Cement Material Intervals 6-47 ft. Placement Method poured from the top. GRAVEL PACK: Size none **TEST DATA** October 8 1978 Date Tested Static Water Level Prior to Test 50 ft. Type of Test Pump Submersible two hours Length of Test Sustained Yield (Metered) 30 gpm TOTAL DEPTH 200 ft. Final Pumping Water Level 125 ft. Use additional pages necessary to complete log.

PUMP INSTALLATION REPORT	
Pump Make Sta-Rite	
Type Submersible	
Powered by <u>Electricity</u> HP 2	
Pump Serial No. 20P4	WATER WATER
Motor Serial No. <u>GO2S</u>	WATER WELL WATER
Date Installed October 8, 1978	
Pump Intake Depth <u>185 ft</u>	WATER STATES
Remarks	
WELL TEST DATA WITH PERMANENT PUMP Date TestedOctober 8, 1978 Static Water Level Prior to Test50_ft. Length of Test two Hours	DEPTH TO INTAKE DEBLANDOWN DEALS SHOW
Sustained yield (Metered) 30 GPM Pumping Water Level 125 ft.	
Remarks	
CONTRACTORS STATEMENT	
The undersigned, being duly sworn upon oath, de	poses and says that he is the contractor of the well or read the statement made hereon; knows the content yledge.

Signature Ital S Hand	License No. 150
State of Colorado, County of ERPASE	SS
Subscribed and sworn to before me this	, 19 <u>8 C</u> .
Subscribed and sworn to before me this \mathcal{L} day of \mathcal{L} My Commission expires: $\mathcal{L} = \mathcal{L} = \mathcal{L} = \mathcal{L}$ Notary Public $\mathcal{L} = \mathcal{L} = \mathcal{L} = \mathcal{L} = \mathcal{L}$	
Notary Public (Asime Barrett	

COLORADO DIVISION OF WATER RESOURCE

818 Centennial Bldg., 1313 Sherman St., Denver, Colore

PERMIT APPLICATION FORM

(X) A PERMIT TO USE GROUND WATER (X) A PERMIT TO CONSTRUCT A WELL FOR: (X) A PERMIT TO INSTALL A PUMP

OCT 1 1 1978 WATER RESOURCES STATE ENGINEER STATE ENGINEER

cola

Application must be complete where applicable. Type or print in BLACK INK. No overstrikes or erasures unless initialed.

REPLACEMENT FOR NO. Un Repetrated
()OTHER
WATER COURT CASE NO.

/ WATER COURT	CASE NO.
() APPLICANT - mailing address	FOR OFFICE USE ONLY: DO NOT WRITE IN THIS COLUMN
NAME Western Museum of Mining & Industry	Receipt No. 99064
STREET 1025 Northgate Rd.	Basin Dist.
CITY Colorado Springs, Colorado 80908	CONDITIONS OF APPROVAL
(State) (Zip) TELEPHONE NO. 495-2182	This well shall be used in such a way as to cause no material injury to existing water rights. The
(2) LOCATION OF PROPOSED WELL	issuance of the permit does not assure the applicant that no injury will occur to another vested water right or preclude another owner of a vested water
County El Paso	right from seeking relief in a civil court action.
	APPROVED AS A REPLACEMENT FOR WELL NO. 10902 FOR DOMESTIC USE, INCLUDING THE IRRIGATION OF
Twp. 12 S Rng. 66 W 6th P.M	
(3) WATER USE AND WELL DATA	THE EXISTING WELL MUST BE PLUGGED AND ABANDON ACCORDING TO THE REVISED AND AMENDED RULES AN
Proposed maximum pumping rate (gpas 15	REGULATIONS FOR WATER WELL AND PUMP INSTALLAT CONTRACTORS. THE ENCLOSED AFFIDAVIT MUST BE
Average annual amount of ground water to be appropriated (acre-feet):	SUBMITTED WITHIN SIXTY (60) DAYS AFTER THE CONSTRUCTION OF THE NEW WELL, AFFIRMING THAT
Number of acres to be irrigated:	WELL NO. 109029 WAS PLUGGED AND ABANDONED
Proposed total depth (feet): 200 ft.	
Aquifer ground water is to be obtained from: Daws on	
Owner's well designation Not Only well	
GROUND WATER TO BE USED FOR:	
() HOUSEHOLD USE ONLY - no irrigation (0) (X) DOMESTIC (1) () INDUSTRIAL (5) () LIVESTOCK (2) () IRRIGATION (6) () COMMERCIAL (4) () MUNICIPAL (8)	
(+OTHER (9)	APPLICATION APPROVED
DETAIL THE USE ON BACK IN (11)	PERMIT NUMBER 109029 - H
(4) DRILLER	DATE ISSUED JUL 27 1979
Name W.V. Harding & Sons	EXPIRATION DATE JUL 27 1981
Street 1409 Bates Dr.	Buch & And
City Colorado Springs, Colorado 80909 (State) (Zin)	DE STATE ENGINEER)
Teleghone No. 633-9775 Lic. No. 150	1.D. 2 (C COUNTY)

(5) THE LOCATION OF THE PROPOSED WELL and the area on which the water will be used must be indicated on the diagram below. Use the CENTER SECTION (1 section, 640 acres) for the well location.	(6) THE WELL MUST BE LOCATED BELOW by distances from section lines.
+ - + - + - + - +	150 ft. from north sec. line
1 MILE, 5280 FEET	725 ft. from west sec. line
+ + + + + + + +	LOTBLOCKFILING #
1	SUBDIVISION
+ - + NORTH SECTION LINE	(7) TRACT ON WHICH WELL WILL BE
, NORTH,	LOCATED Owner: Western Musseum of
	Mining & Industry 70 Will this be
	the only well on this tract? No
SECTION COLLDBS	(8) PROPOSED CASING PROGRAM
TINE TINE TO THE TOTAL THE TOTAL TO THE TOTAL THE TOTAL TO THE TOTAL THE TOTAL TO T	Plain Casing
	5 in. from0 ft. to5 ft.
	in. fromft. toft. Perforated casing
SOUTH SECTION LINE	5in. from150ft. to200ft.
	in. from ft. to ft.
	(9) FOR REPLACEMENT WELLS give distance
++++	and direction from old well and plans for plugging it:
The scale of the diagram is 2 inches = 1 mile Each small square represents 40 acres	100 ft. Northwest of old well.
Each small square represents 40 acres. WATER EQUIVALENTS TABLE (Rounded Figures)	Old Well to be filled & plugged
An acre-foot covers 1 acre of land 1 foot deep 1 cubic foot per second (cfs) 449 gallons per minute (gpm)	
A family of 5 will require approximately 1 acre-foot of water per year. 1 acre-foot 43,560 cubic feet 325,900 gallons.	
1,000 gpm pumped continuously for one day produces 4.42 acre-feet.	
(10) LAND ON WHICH GROUND WATER WILL BE USED:	
Owner(s): Western Museum of Mining & Industry Legal description: NWk NWk Sec 7 T 12 S R 66 W 6th F	No. of acres: 70
(11) DETAILED DESCRIPTION of the use of ground water: Househo	
system to be used. Water to be used for Domestic purpo	
Septic System meets County specific	ations, WATER WICE ALSO BE USAP
ROA A SUAL MUIGUM RRITHOOM AND FOR FIRE PROTECTIO	N FOR THE FARMHOUST, BARNS, JAUSTUM BEDO
(12) OTHER WATER RIGHTS used on this land, including wells. Giv	e Registration and Water Court Case Numbers.
Type or right Used for (purpose)	Description of land on which used
none	
(13) THE APPLICANT(S) STATE(S) THAT THE INFORMATION	ON SET FORTH HEREON IS
TRUE TO THE BEST OF HIS KNOWLEDGE.	
& Freds M. Fana, Chairman	
SIGNATURE OF APPLICANT(S)	

7,810		SUPPL	EMENTAL INFORMATION		DIV II
Initial Perm Final Permit		ay an arrange and an arrange and arrange arrange and arrange arrange arrange and arrange arrange arrange arrange and arrange arran	and the second s	Date verba	l approval given:
	NO. FLEEN MASSEUM	REQUEST Driller/	FOR VERBAL APPROVAL	Location	7-25-78
	4 tND		'LO FARDING	County:	ELPASO
Address:		Lic. No.	Phone		
- Addition any happy in the part of the factor of the fact	++++++++++++++++++++++++++++++++++++++	New	Remi VI in	1.4.	wp./25 Rng. 6644
Phone	i surrementitii ili jiin tigerigi — iing fi siga muru aa aa sharahah ii ili dha aa aa ahaa aa aa ahaa aa aa aa		Repl. No. DOM		
Approved	Yes No	Alt. Pt. I	Div. T.H.	Distances :	from Sec. Lines
By:	пистовнования	Proposed I	epth: Date of Construction	Casing:	Plain:
ID	County		The second secon	traction or program to the state of the stat	Perf:
			Subdivision		
Date Initial	Contact and Number		<u> </u>	KS	
		LE	& KEPL. Ce		change
And the second s	Em fri ukkasiu an sa az u u ^{mag} i Pi 40 keliku u usunu _P u p _{erin} u ke-silin mancemun ukasa-sa perina	-+ (4		e l
And the second s			THE TILL	Kin	
	A STATE OF THE STA		T		
		100			29-75
	Sida	100	VAN	10	11-78
	7.00	7		1 /	
	A CONTRACTOR OF THE CONTRACTOR	M	ag, of American contrary paying a graph for contrary the description of the Company of the Compa		
The state of the s		And a marketing and a second an	()	. 11-	<u> </u>
			C	12 1	1 - 71
			100	17.5	9 - 98
A CONTRACTOR OF THE STATE OF TH	поменьный кака простительно общення для для поменьности для для поменьности для для поменьности для		aget to the section of the confidence of the section of the sectio		
The control of the co	The second secon			· / ^ · ·)	
The second secon	Checke	A w/ds	EUAYUS Z		
	and the sequence of the sequen			3-16	1-75
	1.30	79	- * .	/	U 111
Notice and the Control of the Contro	менения подпечения в	p to Constitution of the Market of the Constitution of the Constit	us 1 mil	PHAIRMAN (1991)	an managang pangganan sangganan sangganan managanan managanan managanan managanan managanan managanan managana
Additional Hillian and the way of the Principle of the Pr		TO THE SECOND PROPERTY OF THE SECOND PROPERTY	And the state of t	and the second seco	
Markette transport of the second seco		index on the spirit spir	J. J. Kon	-consequences of the consequence	4-78
AAAAAA Million Constitute William Controller Singama (All	Manufacturan and a contract of the contract of				28-79
					70
AMERICA MALAPERIOR I VIETNAMA PER SECURITA MALAPERIOR I VIETNAMA PER SECURITA PER S	ng 0,1 Sistinglepassor börur odossorianon approprietari Hattifdebrimingspysser	Andrewsky grown and the Machine Copy of the State of the	The second secon		30 276
Market Ma	1	H.,			
Bithysum sameum biggeriden mille and our communication (100% of by rife to special programs).	KACCEPU	1 Sca	AYNT C	7.7	
		737	9 2	1-2	4-79
	Manufacture and the second sec	Pan	100-50	_1 4	, , , , , , , , , , , , , , , , , , ,
41	and the administration of the state of the s		10000	7/ /	55, 7-17.

| |